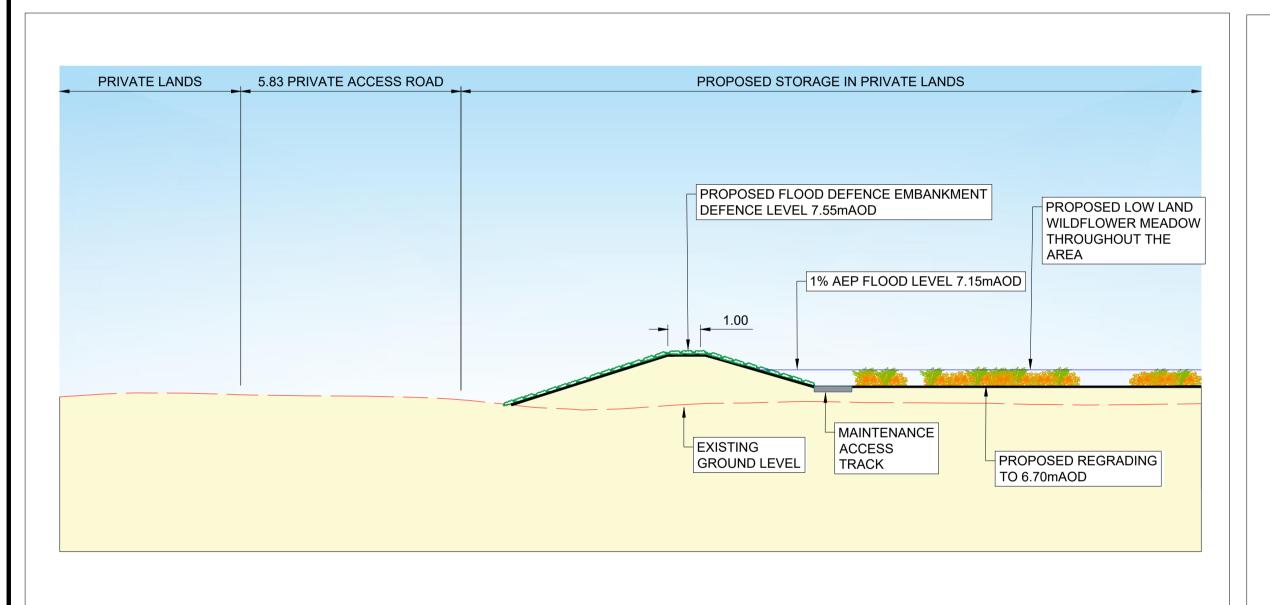
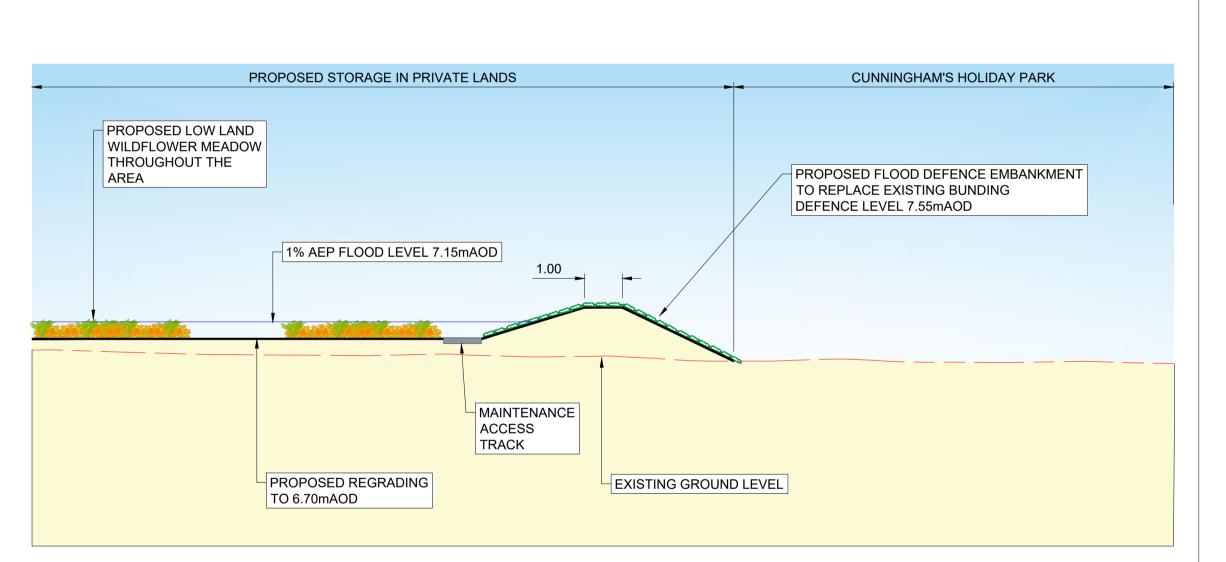
Section A-A scale1:100@A1 CUNNINGHAM'S HOLIDAY PARK PRIVATE PROPOSED STORAGE IN PRIVATE LANDS PROPERTY TOPOGRAPHIC MODIFICATIONS PROPOSED MARGINAL PLANTING ON PROPOSED LOW LAND WILDFLOWER THE BANKS OF THE STREAM PROPOSED FLOOD DEFENCE EMBANKMENT MEADOW THROUGHOUT THE AREA PROPOSED FLOOD DEFENCE EMBANKMENT TO REPLACE EXISTING BUNDING DEFENCE LEVEL 7.55mAOD DEFENCE LEVEL 7.55mAOD PROPOSED BOULDERS ALONG THE STREAM 1% AEP FLOOD LEVEL 7.15mAOD 1.00 EXISTING GROUND LEVEL MAINTENANCE ACCESS TRACK MAINTENANCE ACCESS TRACK EXISTING FOUL NETWORK ALIGNMENT, DEPTH AND DIAMETER TBC DURING DETAILED DESIGN PROPOSED REGRADING TO WESTERN TRIBUTARY TWO-STAGE CHANNEL REALIGNMENT PROPOSED REGRADING TO EXISTING WESTERN TRIBUTARY OPEN FACILITATE STORAGE FACILITATE STORAGE INVERT LEVEL 5.50mAOD (TBC DURING DETAILED DESIGN) CHANNEL TO BE FILLED IN TO FORM WITH SIDE SLOPES AT 1:2 PROPOSED FLOOD DEFENCE EMBANKMENT DRAWING NOTES 1. ALL DIMENSIONS SHOWN ARE IN METRES UNLESS OTHERWISE STATED AND

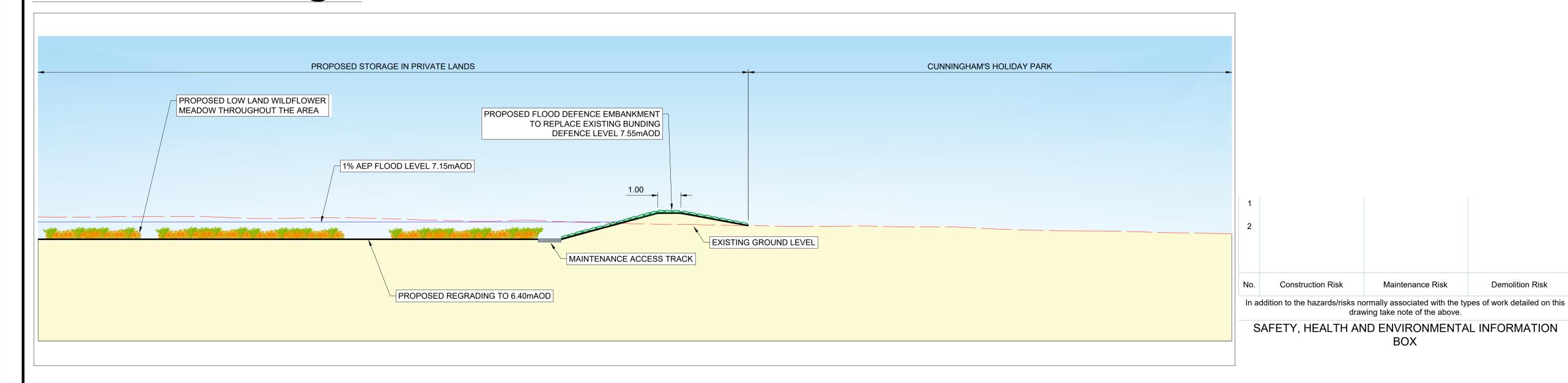
Section B-B scale1:100@A1



Section C-C scale1:100@A1



Section D-D scale1:100@A1



- LEVELS IN METRES ABOVE ORDNANCE DATUM.
- 2. DO NOT SCALE FROM THIS DRAWING. ALL DIMENSIONS MUST BE CHECKED/VERIFIED ON SITE.
- 3. ANY DISCREPANCIES NOTED ON SITE ARE TO BE REPORTED TO THE ENGINEER IMMEDIATELY.
- 4. THE LOCATIONS OF ANY KNOWN SERVICES SHOWN ON THIS DRAWING ARE APPROXIMATE AND FOR GUIDANCE ONLY. THE CONTRACTOR WILL CONFIRM THE LOCATION OF ANY SERVICES PRIOR TO THE
- COMMENCEMENT OF ANY WORKS. THIS DRAWING IS NOT TO BE USED FOR CONSTRUCTION.
- 6. THE ELECTRONIC VERSION OF THIS DRAWING IS NOT TO BE USED FOR SETTING OUT.

REFERENCE DRAWINGS

P4 (FIELD SOUTH OF

MOBILE HOME PARK)

19109-JBAI-XX-XX-DR-L-02121 FLOOD DEFENCES WESTERN TRIBUTARY / VICTORIA STREAM

7.15

FLOOD DEFENCE LEVEL - VICTORIA STREAM / WELL STREAM / WESTERN TRIBUTARY REPORTING POINT LOCATION 1% AEP FLOOD DEFENCE LEVEL (MAOD) DEFENCE MEASURE

7.55

EMBANKMENT

Comments FOR PLANNING SUBMISSION. Rev.: Date 24/06/24 Drawn PB Designed PB Checked MOD Approved MOD A - Approved B - Approved with Revisions C - Do Not Use 24 Grove Island

T +353 (0)61 345 463 E info@jbaconsulting.com

Corbally

www.jbaconsulting.com Twitter @JBAConsulting

KILKEE FLOOD RELIEF SCHEME

FLOOD DEFENCES **WESTERN TRIBUTARY CROSS-SECTIONS**

Demolition Risk

Maintenance Risk

drawing take note of the above.

CLARE COUNTY COUNCIL

The property of this drawing and design vested in Jeremy Benn Associates Ltd. It shall not be reproduced in whole or in part, nor disclosed to a third party, without the prior written consent of Jeremy Benn Associates Ltd.					
rawn:	PB 24/06/2024		Designed: PB		24/06/2024
hecked:	MOD	24/06/2024	Approved: MOD		24/06/2024
roject Reference: 2019s1431 / CGD		Scale: AS SHOWN @ A1			
rawing Number:			Status:	Revision:	Sheet Size:
19109-JBAI-XX-XX-DR-L-02122			A3	C02	A1